Webinar | Local Government Digital Transformation Innovation & Leveraging Location.

11.00am AEST 14th Oct, 2021



The Spatial Distillery Co.

Housekeeping



You'll get the slides via email



We'll send a recorded



You are more than welcome, to use de Q&A box at any time



If you need technical assistance, please reach out to us using the Q&A box









Today's Presenters

Nigel Lester

CEO & Founder, The Spatial Distillery Company



Dan Haigh

Co-Founder, The Spatial Distillery Company



Max Ainscough

Product Manager Precisely







The Spatial Distillery Company brings together 25 years expertise in geospatial technology & enterprise solution deployments across ANZ & SE Asia.





Strategic Partnerships



Google Maps Platform




Lepten










The Spatial Distillery Co. & Local Government





Ingredients

Desktop GIS Web Mapping Mobile BI Spatial Reporting

Datasets Corporate Data 3D/4D IoT

End-Users Key Stakeholders Customers



Distil

Best/Right Technology Options

Quality Data

Data Connectivity

Consulting Training/Mentoring Managed Services Hosting



Enjoy


Empowered Staff

Integrated Data

Powerful Insights

Digital Innovation Delivered

Engaged Community {Nationally, digital transformation was the highest-ranking priority for Local Government organisations.}





"Community expectation of councils are growing faster than budgets, with 78% of LG senior execs surveyed said they are required to "do more with less".

IBRS Local Government Report - 2020



"Digitising a complex transaction can save councils \$90 - \$350 per transaction while simple transaction will save \$20- \$50 saving per transaction."








#EveryLocationCounts

Local Councils are concerned with matters close to our homes, such as building regulations and development, public health, local roads and footpaths, parks and playing fields, libraries, local environmental issues, waste disposal, and many community services.



Leveraging location can assist across local government





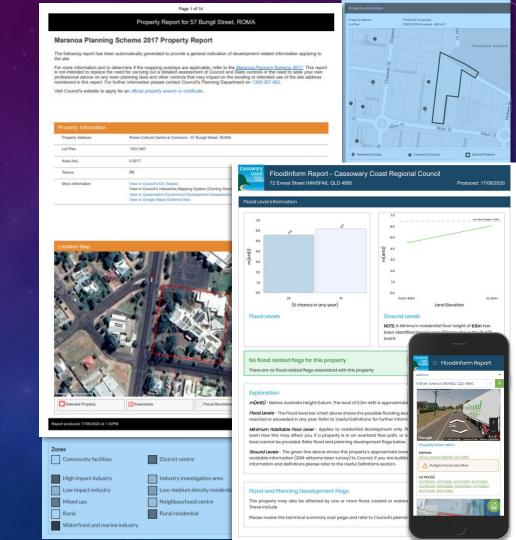
Make it easy for staff & citizens to access services & information

- Mobility is critical Mobile Field Apps
- On-demand access to information & resources
- Allow both staff & citizens self-service their needs. Wherever and whenever they need.



SPECTRUM SPATIAL TRUEVIEW

- Build dynamic and engaging reports with ease
- Go beyond traditional GIS and combine numerous data-sources in real-time using their native languages
- A "Solution Builder" with configurable charting, media, form, and mapping components
- A strong emphasis on interactive reporting that adjusts based upon form-factor and scenario
- Built with agility at its core, and with common API connectivity methods already in place



SPECTRUM SPATIAL TRUEVIEW - EXAMPLE SITES

Property Report Tool

Planning & Investor Portal

Deceased Search

FloodInForm Report

Planning Scheme Report



Council's CairnsPlan
Property Report tool is
an easy and
convenient way to
access planning
scheme information
that relates to a
specific property.




Ideal for an investor with an idea in mind but unsure of where and how to do it.

The tool facilitates searches by proposed land use and identifies suitably zoned land for sale or rent within the search area.



Search tool facilitates access to historical records for deceased at Council managed cemeteries and crematoria.

Returns information relating to the deceased, headstone image and interactive maps to burial plots.



This report provides property flood information for building & development requirements.

Provides information on estimated flood levels, habitable floor level requirements and more technical information.



The tool allows users to search any property within the region and obtain General property information, A summary of the applicable planning scheme zones, local plans and overlays;

Local Government Use Cases



SPECTRUM SPATIAL TRUEVIEW

Location, redefined

Mission



To harness the power of traditional GIS and spatial analytics, presenting to users via a responsive and intuitive interface.

Position



With Spatial logic defined by administrators, we ensure the "true view" of information - anywhere, any time.

Strengths



Able to communicate with data sources in their native language, bringing all results into a normalized structure.

We aim to become a no/low-code platform builder.

Built for Government



Out of the box solution for Australian Local Government VISIT US @

SPATIALDISTILLERY.COM

for more information info@spatialdistillery.com